

Consistent use of Place **Names**

Consistent use of accurate place names is an essential element of effective communication worldwide and supports socio-economic development, conservation and national infrastructure.

That's why the United Nations established a Group of Experts on Geographical Names (UNGEGN).

UNGEGN promotes consistent use worldwide of accurate place names.



United

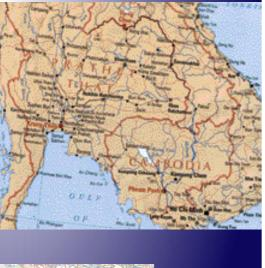
Nations

Group of

Experts on

Geographical

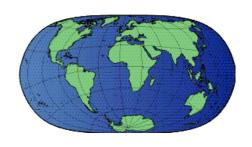
Names




Everyone Benefits


Place names can identify and reflect culture, heritage and landscape. Correct use of accurate place names can provide benefits to local, national and international communities engaged in:

- trade and commerce;
- population censuses and national statistics;
- property rights and cadastre;
- urban and regional planning;
- environmental management sustainable development and conservation;
- natural disaster relief, emergency preparedness and receipt of aid;
- security strategy and peace-keeping operations;
- search and rescue operations;
- * map and atlas production;
- automatic navigation;
- * tourism; and
- communications including postal and news services.













How Consistency Helps

National programmes to standardize names of cities, villages, land and water features offer many benefits. Trade and the provision of essential services are improved at national and international levels. Accurate use of place names assists in relieving political pressures and in promoting peace among nations.

For example, imagine the obstacles in expanding a product or service into a country which uses a different alphabet, has many locations referred to by several names in different languages, or does not have a centralised national place name register accessible internationally.

Consider the difficulty in delivering food quickly to a town in a war-torn country or a natural disaster area if the town is known by different names and recorded in different languages on international, national and local maps and legal documents. In such cases, relief organizations, the media and local administrators cannot share the same frame of reference.

Consistent place naming can make a difference.

Did you know that Cape Town, Kaapstad, Ekapa, Le Cap and Kapkaupunki are all names for the same place? Standardization helps to reduce the confusion that can result when such variations are used interchangeably across different language texts.

Making It Happen - UNGEGN

UNGEGN includes names experts, cartographers, geographers, historians, linguists, planners and surveyors.

Members are responsible for developing and promoting **UNGEGN**'s programmes and activities.

UNGEGNProgrammes

UNGEGN has developed programmes to:


- stimulate the establishment of an authority in each country for national names standardization, giving particular attention to issues associated with multilingual areas and names used by indigenous peoples;
- provide or encourage **training** for countries wishing to form national names authorities, or to create place names registers;
- promote the **application** of nationally standardized names on maps and in documents;
- encourage dissemination of standardized names through publication of national gazetteers (alphabetical lists of names with coordinates and other data);
- promote development of national automated data processing capabilities and international technology exchange;
- encourage collaboration between countries on the standardization of names for transboundary features; and
- promote the use of standardized terminology in connection with place names.



- **UNGEGN** place name activity supports United Nations goals, including:
- maintaining international peace and security;
- developing friendly relations among nations;
- achieving international co-operation in solving economic, social, cultural and humanitarian problems; and
- harmonizing the actions of nations to achieve these ends.









Looking Ahead

To encourage the consistent use worldwide of accurate place names **UNGEGN** is involved in:

- outreach to countries that do not have names standardization mechanisms, databases (digital or manual) or national gazetteers;
- supporting the development of single romanization systems;
- dissemination and wider use of nationally authorized names; and
- development of communication and training tools.

How To Progress

Success of **UNGEGN** programmes is largely dependent upon the implementation of national and local activities by individual countries.

Members of **UNGEGN** act as catalysts to facilitate the required developments and changes to place name infrastructures.

More Information

For more information about the **UNGEGN** programmes and publications, please contact:

UNGEGN Secretariat

Department of Economic & Social Affairs

Statistics Division

DC-1-0852

United Nations

New York, New York 10017

USA

Tel Int. 1 212 963 8564 **Fax Int.** 1 212 963 1270

Publication production sponsor:

Australian Intergovernmental Committee on Survey and Mapping



Published September 1999 Copyright UNGEGN 1999

Permission to publish maps given by: 1. National Institute of Cartography Algeria

2. The Ordinance Survey Office of Ireland

3. Land Information New Zealand

4. Produced under licence from Her Majesty the Queen in Right of Canada, Natural Resources Canada

5. National Geographic Institute of France

Photographs courtesy Land Victoria, Australia (No's 1,5,7)

and Jessica Wilkinson (No's 2,3,4,6,8,10)

